LEASING OPPORTUNITY



187 BATTLEGROUND ROAD

Cowpens, South Carolina

+/-9,512 SF WAREHOUSE SPACE AVAILABLE



Cowpens, SC

FOR LEASE (\$3.30/SF GROSS)

TABLE OF CONTENTS

EXECUTIVE SUMMARY

Executive Summary 1

PROPERTY OVERVIEW

Property Specifications 2
Floor Plan 3

LOCATION OVERVIEW

Property Location	4
Drive-Time Information	5
Spartanburg County Information	6
Upstate South Carolina Information	10







FOR LEASE (\$3.30/SF GROSS)

EXECUTIVE SUMMARY

Lyons Industrial Properties is pleased to offer for lease this industrial facility located at 187 Battleground Road in Cowpens, SC - about two miles off Interstate 85. This building is perfect for companies looking for 9,512 square feet of warehouse space. This facility features 15' ceiling heights, one loading dock and good power, water, and sewer.

The site offers excellent proximity to I-85 giving this property easy access to destinations in any direction. Additionally, this property is only 29 miles to Greenville-Spartanburg International Airport and 31 miles from the Inland Port.

Spartanburg County has a diverse economy comprised of a large industrial sector of Fortune 500 companies, including BMW Manufacturing Company, LLC, Milliken & Company, Michelin, and Cryovac Sealed Air, plus the headquarters of well-known companies such as Advance America and Denny's. According to the New York Times, more than 80 international companies from 19 countries call Spartanburg County home. Since BMW located to Spartanburg in the early 1990s, more than 100 automotive suppliers and companies have also moved into the Upstate region. There are many other industries including plastics, packaging, metalworking and distribution that comprise a large percentage of the local economic base.

Spartanburg County enjoys a reputation as a superior business location, thanks to an exceptional economic climate that helps companies hold down operating costs and increase their return on investment. South Carolina's performance-based tax incentives reward companies for job creation and investment. South Carolina and Spartanburg County have a pro-business philosophy that will help your business thrive!





luke@lyonsindustrial.com



FOR LEASE (\$3.30/SF GROSS)

PROPERTY SPECIFICATIONS

Address: 187 Battleground Rd. Cowpens, SC, 29330

County: Spartanburg

Tax Map ID: 3-10-00-206.00

Property Type: Industrial

Zoning: None; Must Abide by Spartanburg County Unified Land

Management Ordinance In City of Cowpens so check on

zoning in the city limits

Power: Duke Energy

Water: Spartanburg Water

Sewer: Spartanburg Sanitary Sewer (8 in.)

Property Land Size: 5.00 Acres

Topography: Level

Industrial Space: +/- 8,660 SF

Extra Area: +/- 852 SF

Ceiling Height: 15' Clear & 17' to Deck

Column Spacing: 35' X 38'

Date of Construction: 1984

Construction Type: Steel/Masonry

Walls: 4" Brick over 8" Masonry Block

Floor: (Assumed) 4" Reinforced Concrete

Roof: Installed in 2015

Loading Docks: 1 (8'x8.75')

Parking: Ample

Electrical: 120/208V / 800 amps, 120/208V / 225 amps (2 Panels)

Lighting: High Bay LED

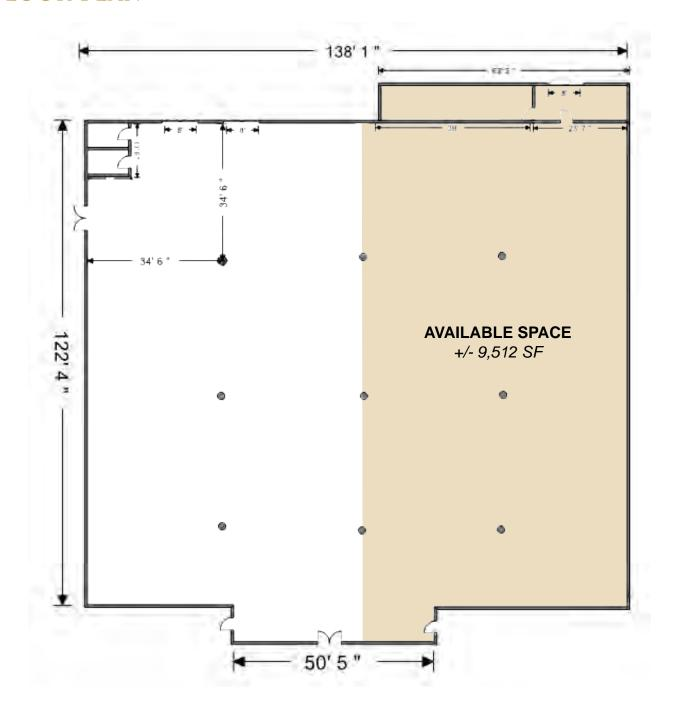
Fire Protection: 100% wet sprinkler, ordinary hazard



luke@lyonsindustrial.com

Cowpens, SC FOR LEASE (\$3.30/SF GROSS)

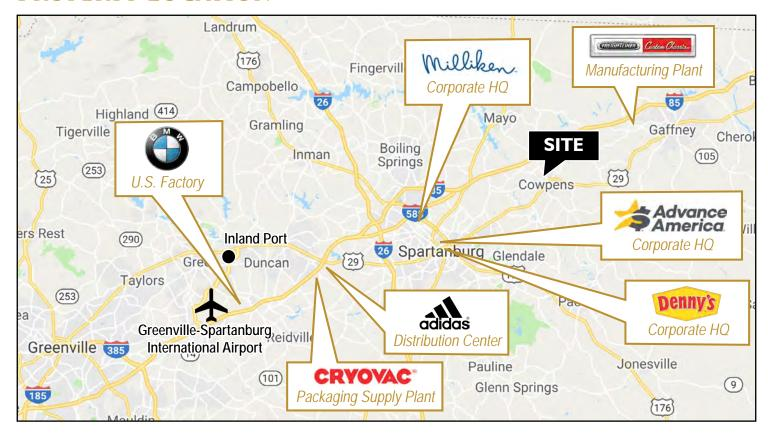
FLOOR PLAN



187 BATTLEGROUND ROAD Cowpens, SC

FOR LEASE (\$3.30/SF GROSS)

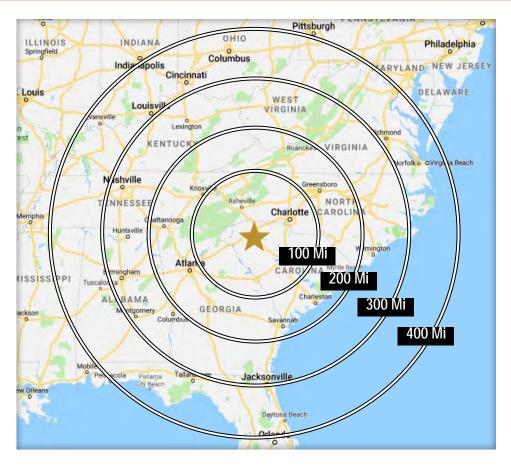
PROPERTY LOCATION





Cowpens, SC

FOR LEASE (\$3.30/SF GROSS)



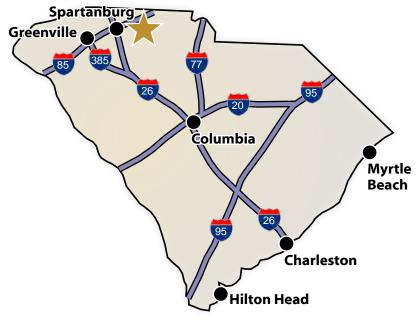
DRIVE TIMES FROM SITE TO MAJOR CITIES

Charlotte, NC	1 Hr 8 Min
Atlanta, GA	3 hr 3 Min
Raleigh, NC	3 Hr 37 Min
Richmond, VA	5 hr 17 Min
Jacksonville, FL	5 Hr 36 Min
Nashville, TN	5 Hr 39 min
Louisville, KY	6 Hr 30 Min
Cincinnati, OH	6 hr 42 Min
Washington, DC	7 Hr 25 Min
Mobile, AL	7 Hr 30 Min
Columbus, OH	7 Hr 39 Min
Orlando, FL	7 Hr 46 Min
Indianapolis, IN	8 Hr 14 Min

DRIVE TIMES FROM THE SITE (South Carolina)

I-85	3 Min
I-26	16 Min
I-385	34 Min
I-77	1 Hr 11 Min
I-20	1 Hr 31 Min
I-95	2 Hr 23 Min

Spartanburg	22 Min
Greenville	42 Min
Columbia	1 Hr 41 Min
Charleston	3 Hr 20 Min
Hilton Head	3 Hr 59 Min
Myrtle Beach	4 Hr 10 Min



Cowpens, SC

FOR LEASE (\$3.30/SF GROSS)

SPARTANBURG COUNTY INFO



Spartanburg County

Formed in 1785, Spartanburg County and its county seat were named for the Spartan Regiment, a local militia unit that fought in the Revolutionary War. The county has grown from a frontier trading post and later a major textile center to an important, more diversified, manufacturing center. Spartanburg County also is an international business center with the highest per capita foreign investment and more than 110 international firms, including BMW Manufacturing Corporation. Spartanburg County offers businesses an excellent transportation system, including highways, rail and truck lines, Greenville-Spartanburg International Airport, and proximity to the Port of Charleston. Spartanburg's location at the crossroads $of two\,major\,interstate\,highways, I-85\,and\,I-26, put it\,at$ the top of the list for business and personal relocation.



Total Population

			Growth
2010	2018	2023	Rate ¹
284,307	311,771	330,347	1.16%
1,362,073	1,482,416	1,563,925	1.08%
4,625,364	5,108,693	5,437,217	1.25%
	284,307	284,307 311,771 1,362,073 1,482,416	284,307 311,771 330,347 1,362,073 1,482,416 1,563,925

Projected Annual Growth Rate 2018-2023

luke@lyonsindustrial.com

Cowpens, SC

FOR LEASE (\$3.30/SF GROSS)

SPARTANBURG COUNTY INFO (CONT.)

Population by Age

	2010	2018	2023
Under 5	6.7%	6.1%	5.9%
5 to 9	6.7%	6.4%	6.2%
10 to 14	6.8%	6.4%	6.5%
15 to 24	14.0%	12.8%	12.3%
25 to 34	11.9%	13.1%	12.3%
35 to 44	13.7%	12.1%	12.7%
45 to 54	14.4%	13.3%	12.3%
55 to 64	12.4%	13.2%	13.1%
65+	13.5%	16.6%	18.7%

38.5% of the population is prime working age

Households & Families

	2010	2018	2023
Total Households	109,246	119,046	125,936
Total Families	75,404	80,882	85,052
Average HH Size	2.5	2.5	2.6
Renter Occupied*	30.2%	31.0%	30.6%
Owner Occupied*	69.8%	69.0%	69.4%

*Housing tenure data is a percentage of total occupied housing unit:

Population by Race & Ethnicity

	2010	2018	2023
White	72.3%	71.7%	70.8%
Black	20.6%	19.9%	19.5%
American Indian/ Alaska Native	0.3%	0.3%	0.3%
Asian	2.0%	2.4%	2.7%
Hawaiian/ Pacific Islander	0.0%	0.0%	0.1%
Some Other Race	3.1%	3.5%	4.1%
Two or More Races	1.7%	2.1%	2.5%
Hispanic Origin (Any Race)	5.9%	6.7%	7.8%

Median Household Income

	2018	2023
Spartanburg County	\$49,047	\$54,853
South Carolina	\$50,748	\$56,462
United States	\$58,100	\$65,727

Per Capita Income

	2018	2023
Spartanburg County	\$25,193	\$28,750
South Carolina	\$27,697	\$31,565
United States	\$31,950	\$36,530

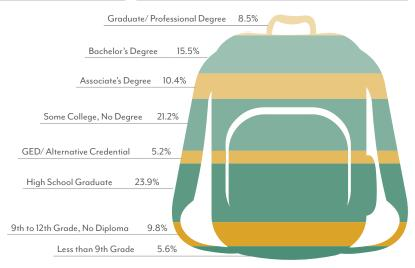
2018 Highest Education Attainment, Age 25+

High School Diploma or Higher



Bachelor's Degree or Higher





Cowpens, SC

FOR LEASE (\$3.30/SF GROSS)

SPARTANBURG COUNTY INFO (CONT.)



Iravel Distance t	o Work	
Less than 10 miles	45.3%	76.4% of
10-24 miles	31.1%	workers trave
25-50 miles	8.7%	less than 25 miles
50 miles or more	14.8%	25 lilles

Worker Inflow/Outflow



Live and Work in Spartanburg County	:	69,286
Commute into Spartanburg County	:	55,424
Commute Out of Spartanbura County		50.477

Where Do Spartanburg County Workers Live?

Spartanburg County	55.6%
Greenville County	16.3%
Cherokee County	4.0%
Anderson County	2.5%
Union County	2.0%
Laurens County	1.8%
Richland County	1.4%
Pickens County	1.4%
York County	1.1%
Lexington County	1.0%

Employment by Industry

Agriculture/Mining	0.7%	1,007
Construction	6.3%	9,059
Manufacturing	20.8%	29,908
Wholesale Trade	3.0%	4,314
Retail Trade	12.5%	17,974
Transportation/Utilities	4.7%	6,758
Information	1.5%	2,157
Finance/Insurance/Real Estate	4.2%	6,039
Services	44.1%	63,411
Public Administration	2.3%	3,307
Total	100%	143,790

2018 Civilian Population in Labor Force (16+)

Employed	96.0%
Unemployed	4.0%

Gross Retail Sales by Fiscal Year



Business Establishments by Industry





187 BATTLEGROUND ROAD Cowpens, SC

FOR LEASE (\$3.30/SF GROSS)

SPARTANBURG COUNTY INFO (CONT.)

Top 5 Manufacturing Employers

Company	Employees	Primary Product(s)
BMW Manufacturing Corporation	8,800	Automobile manufacturing
Milliken & Company	4,007	Textiles
Michelin North America	3,435	Tires
Adidas	2,520	Sporting and recreational goods and supplies
DraexImaier Automotive of America LLC	1,075	Wire harnesses

Top 5 Non-Manufacturing Employers

Company	Employees	Industry
Spartanburg Regional Healthcare System	6,100	Healthcare
Mary Black Health System, LLC	1,400	Healthcare
AFL	858	Logistics
Benore Logistics Systems Inc	800	Logistics
University of South Carolina Upstate	563	Education



Airport Access

Greenville Spartanburg International

- 50 non-stop daily departures
 - 16 major cities and 19 major
 - Allegiant Air
 - American Airlines Delta
 - Frontier Airlines
 - Southwest Airlines United Airlines

Spartanburg Downtown Memorial Airport



Port Access

Inland Port Greer

- 37 Miles from the City of Spartanburg
- 124,817 Rail Lifts in 2017
- 20.4% growth from 2016

Port of Charleston

- 227 Miles from the City of Spartanburg
- 2.2 M TEUs handled in 2017
- 9.0% growth from 2016



Highway Access

- 1-85
- I-585 1-26

- Highways US 176
 - US 29
 - US 221



Rail Access

CSX

Norfolk-Southern

US 215



Upstate SC Alliance John Lummus, President/CEO 864.283.2300 www.upstatescalliance.com



Appalachian Council of Governments 30 Century Circle, Greenville, SC 29607 864.242.9733 www.scacog.org

Additional Resources

www.economicfuturesgroup.com www.spartanburgcounty.org

www.spartanburgchamber.com www.southcarolinaparks.com

www.sciway.net www.upstateforever.org

Sources: ESRI Business Analyst (2018 and 2023 Estimates); US Census Bureau (2010 Census Data); US Bureau of Labor Statistics; Longitudinal Employer-Household Dynamics, US Census Bureau (2015), Manufacturer's News, Appalachian Council of Governments, Spartanburg Economic Futures Group, and SC Department of Revenue and Taxation (Fiscal Year



Cowpens, SC

FOR LEASE (\$3.30/SF GROSS)

UPSTATE SOUTH CAROLINA INFO



Upstate Region

A diverse range of companies seeking a competitive advantage have found a business-friendly trifecta in Upstate South Carolina: a top-ranked business climate, a world-class research environment and a superb quality of life.

They are drawn here by our favorable tax rates, market accessibility and the quality and availability of our workforce. Supporting this is our dedication to research and innovation, including R&D facilities for Michelin, Fuji and General Electric and research centers that support the automotive, life sciences, plastics and photonics industries. And it's all set in a region where cost of living is about 10 percent lower than the national average and cultural and recreational opportunities cater to a diverse range of tastes.



Total Population

				Growth
	2010	2018	2023	Rate ¹
Upstate Region	1,362,073	1,482,416	1,563,925	1.08%
South Carolina	4,625,364	5,108,693	5,437,217	1.25%
United States	308,745,538	330,088,686	343,954,683	1.25%

¹Projected Annual Growth Rate 2018-2023

Cowpens, SC

FOR LEASE (\$3.30/SF GROSS)

UPSTATE SOUTH CAROLINA INFO (CONT.)

Population by Age

	2010	2018	2023
Under 5	6.5%	5.9%	5.8%
5 to 9	6.4%	6.2%	6.0%
10 to 14	6.6%	6.2%	6.4%
15 to 24	14.2%	13.0%	12.6%
25 to 34	12.1%	12.8%	12.0%
35 to 44	13.3%	12.2%	12.5%
45 to 54	14.4%	13.1%	12.3%
55 to 64	12.4%	13.4%	13.1%
65+	14.1%	17.1%	19.3%

38.1% of the 2018 population is prime working age

Households & Families

	2010	2018	2023
Total Households	532,065	576,869	607,901
Total Families	363,466	387,711	406,033
Average HH Size	2.5	2.5	2.5
Renter Occupied*	30.5%	33.6%	33.2%
Owner Occupied*	69.5%	66.4%	66.8%

*Housing tenure data is a percentage of total occupied housing units

Population by Race & Ethnicity

	2010	2018	2023
White	75.5%	75.0%	74.2%
Black	18.3%	17.7%	17.4%
American Indian/ Alaska Native	0.3%	0.3%	0.3%
Asian	1.4%	1.7%	2.0%
Hawaiian/ Pacific Islander	0.0%	0.0%	0.0%
Some Other Race	2.8%	3.2%	3.6%
Two or More Races	1.6%	2.0%	2.4%
Hispanic Origin (Any Race)	5.5%	6.4%	7.2%

Median Household Income

	2018	2023
Upstate Region	\$48,817	\$54,509
South Carolina	\$50,748	\$56,462
United States	\$58,100	\$65,727

Per Capita Income

	2018	2023
Upstate Region	\$26,714	\$30,457
South Carolina	\$27,697	\$31,565
United States	\$31,950	\$36,530

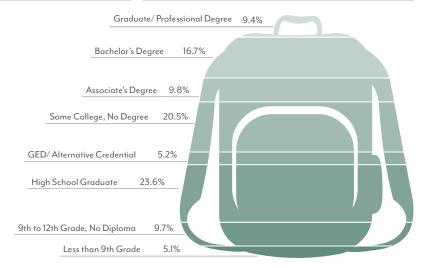
2018 Highest Education Attainment, Age 25+

High School Diploma or Higher



Bachelor's Degree or Higher





bobby@lyonsindustrial.com

Cowpens, SC

FOR LEASE (\$3.30/SF GROSS)

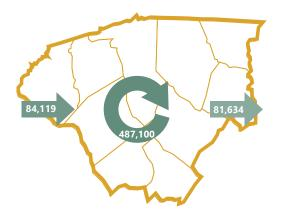
UPSTATE SOUTH CAROLINA INFO (CONT.)



13.5%

Worker Inflow/Outflow

50 miles or more



Live and Work in the Upstate Region	487,100
Commute into the Upstate Region	84,119
Commute Out of the Upstate Region	: 81.634

Where Do Upstate Workers Live?

Greenville County	38.0%
Spartanburg County	18.6%
Anderson County	9.4%
Pickens County	5.2%
Greenwood County	3.7%
Oconee County	3.3%
Laurens County	3.0%
Richland County	2.7%
Cherokee County	2.4%
Lexington County	1.5%

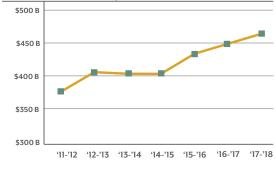
2018 Employment by Industry

Agriculture/Mining	0.7%	46,732
Construction	6.4%	42,727
Manufacturing	19.4%	129,516
Wholesale Trade	3.0%	20,028
Retail Trade	11.6%	77,442
Transportation/Utilities	4.7%	31,378
Information	1.3%	8,679
Finance/Insurance/Real Estate	4.5%	30,042
Services	45.7%	305,096
Public Administration	2.7%	18,025
Total	100%	667,607

2017 Civilian Population in Labor Force (16+)

Employed	96.0%
Unemployed	4.0%

Gross Retail Sales by Fiscal Year



2018 Business Establishments by Industry



187 BATTLEGROUND ROAD Cowpens, SC

FOR LEASE (\$3.30/SF GROSS)

UPSTATE SOUTH CAROLINA INFO (CONT.)

Top 5 Manufacturing Employers

<u> </u>		
Company	Employees	Primary Product(s)
BMW Manufacturing Corporation	8,800	Automobile manufacturing
Michelin North America	5,073	Tire manufacturing
General Electric Company	4,220	Turbines and turbine generator sets
ZF Transmissions	2,700	Automotive transmissions
Robert Bosch	2,400	Automotive components

Top 5 Non-Manufacturing Employers

Company	Employees	Industry
Greenville Health System	16,893	Healthcare
Greenville County Schools	10,095	Public Education
Spartanburg Regional Healthcare System	6,100	Healthcare
Clemson University	5,222	Higher Education
Bon Secours St. Francis Health System	4,355	Healthcare



- Greenville Spartanburg International 50 non-stop daily departures
 - 16 major cities and 19 major airports across the US
 - Allegiant Air American Airlines

 - Frontier Airlines
 - Southwest Airlines United Airlines

Other regional airports



Inland Port Green

- 124,817 Rail Lifts in 2017
- 20.4% growth from 2016

Port of Charleston

- 2.2 M TEUs handled in 2017
- 9.0% growth from 2016



Interstates

- I-385
- I-585



Rail Providers

- Norfolk Southern
- Greenville & Western
- Pickens
- Carolina Piedmont

Additional Resources

www.growlaurenscounty.com

Abbeville County Development Board www.investabbevillecounty.com Alliance Pickens www.alliancepickens.com Anderson County Economic Development econdev.andersoncountysc.org Cherokee County Development Board www.cherokeecountydevelopmentboard.com Laurens County Development Board

Greenville Area Development Corporation

www.gogadc.com

Greenwood Partnership Alliance

www.partnershipalliance.com

Oconee Economic Alliance

www.investoconeesc.com Spartanburg Economic Futures Group

www.economicfuturesgroup.com

Union County Development Board

www.uniondevelopmentboard.com





Appalachian Council of Governments 30 Century Circle, Greenville, SC 29607 864.242.9733 www.scacog.org

124 Verdae Blvd #202, Greenville, SC 29607 864.283.2300 www.upstatescalliance.com

Upstate SC Alliance

Sources: ESRI Business Analyst (2018 and 2023 Estimates); US Census Bureau (2010 Census Data); US Bureau of Labor Statistics; Longitudinal Employer-Household Dynamics, US Census Bureau (2015 Commuting Patterns), Manufacturer's News, Appalachian Council of Governments, Upstate SC Alliance, local economic development organizations, and SC Department of Revenue and Taxation (Fiscal Year Retail Sales).